Water Supply Assessment for Talking Rock Creek Dam No. 2 Pickens County, Georgia



Prepared for: Georgia State Soil and Water Conservation Commission

> Prepared by: Schnabel Engineering Jordan Jones and Goulding

> > December 28, 2007





EXECUTIVE SUMMARY

The Georgia Soil and Water Conservation Commission (GSWCC), in partnership with the Natural Resources Conservation Service (NRCS) and the Georgia Environmental Protection Division (EPD) initiated a study to evaluate whether or not any of the existing watershed dams, designed and constructed under federal laws PL 544 and PL 566, could be modified to serve as water supply reservoirs. The evaluation process went through several iterations, the most recent of which can be found in the Finding Report dated December, 2007 on file with the GSWCC. The Finding Report identified 20 structures that had sufficient potential for relatively high yields with relatively small environmental and infrastructural impacts, when compared to the other projects evaluated. The selected twenty dams were further evaluated to identify project parameters.

The following report summarizes the evaluation of Talking Rock Creek Dam Number 2, which is located in Pickens County, Georgia. For the purposes of this report, the existing normal pool will be raised to impound a water supply pool having a surface area of approximately 124 acres.

For convenience, the following summary lists the major findings of this evaluation. This summary should not be utilized as a separate document or in lieu of reading the entire report, including the Appendix.

- Approximately 249 acres of land will be impacted by the proposed reservoir and dam raising
- Approximately 3 structures will be impacted by the proposed reservoir and dam raising
- Four county roads will be impacted.
- For the modeled conditions, the drought of record in the Talking Rock Creek Dam No. 2 basin is the period 1986-1988. For a water supply storage of approximately 1,100 million gallons, the safe yield of the reservoir is estimated to be 1 mgd.
- Approximately 28 acres of palustrine wetlands will be impacted by the proposed reservoir and dam raising
- Approximately 2 acres of lacustrine/palustrine open waters will be impacted by the proposed reservoir and dam raising
- Approximately 14,117 linear feet of lower perennial streams will be impacted by the proposed reservoir and dam raising
- Approximately 1,697 linear feet of intermittent streams will be impacted by the proposed reservoir and dam raising
- Review of existing cultural resources information identified one cultural resource within the maximum reservoir pool limits of Talking Rock Creek No. 2.
- Review of available information did not indicate any primary or secondary trout streams, or 303(d) / 305(b) listed streams occurring within the maximum reservoir pool limits.
- Project cost is estimated in 2007 dollars at \$48,000,000.

PREFACE

The results of the analyses presented herein are based upon United States Geological Survey (USGS) quadrangle maps and, therefore, should be utilized for planning purposes only. If the subject project is identified as having a possibility of progressing past this analysis, additional studies will be required. These studies will include but not be limited to detailed environmental evaluations, detailed yield analyses, preliminary engineering design, and detailed cost estimating. These additional studies will be required prior to beginning detailed design work and/or land acquisition. The level of study presented herein shall be considered as a screening tool to evaluate the proposed project relative to other projects. Until further studies are performed, actual yield and costs associated with the entire project cannot be readily determined.

TABLE OF CONTENTS

EXECUTIVE SUMMARY	
PREFACE	
INTRODUCTION	1
BACKGROUND	1
ENGINEERING FACTORS	
SAFE YIELD ANALYSIS	9
RESULTS	
ENVIRONMENTAL CONSIDERATIONS	
PROJECT CONSTRUCTION COST ESTIMATE NARRATIVE	
APPENDIX	

INTRODUCTION

The project team of Schnabel Engineering South, LLC (Schnabel), Jordan Jones and Golding (JJ&G), Joe Tanner and Associates, and the Law Office of William Thomas Craig were retained by the Georgia State Investment and Financing Commission as the agent for the Georgia Soil and Water Conservation Commission to evaluate 166 existing flood control structures. The subject structures were originally designed and constructed under Federal laws PL 544 and PL 566 to control storm water runoff (flooding) and collect sediment. The goal of this evaluation was to identify impoundments that could be enlarged to provide a relatively reliable water supply. The results of the evaluation were utilized to select twenty of the dams and reservoirs that had potential for relatively high yields with relatively small environmental and infrastructural impacts, when compared to the other projects evaluated. The selected twenty dams were further evaluated to identify project parameters. The additional evaluation included the following:

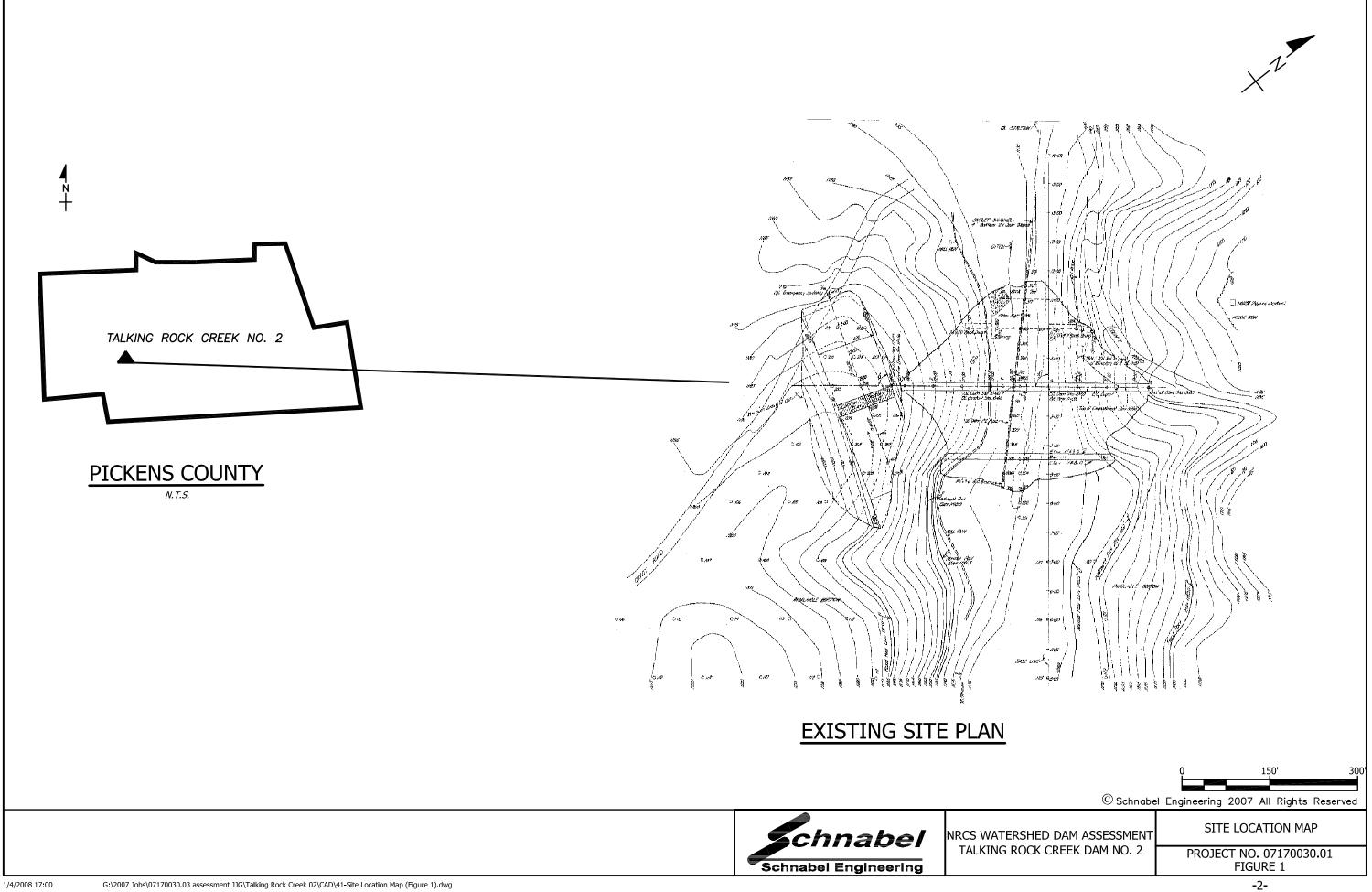
- More detailed yield analyses
- More detailed environmental evaluation
- Cost estimation of proposed modifications

The Talking Rock Creek Dam No. 2 in Pickens County, Georgia was one of the structures selected for further evaluation.

BACKGROUND

The subject dam, Talking Rock Creek Sub-Watershed Coosa River Watershed Dam Number 2 (TR # 2), is located approximately 7 miles west of Jasper, Georgia in Pickens County. More specifically, the dam is located on Scarecorn Creek just upstream of the intersection of Hill City Road and Matthews Road.

The existing dam was designed in 1961 and constructed in 1961. As designed, the dam had a crest elevation of 1185 feet and impounded a reservoir that had a surface area of approximately 7 acres at a normal pool elevation of 1141.5 feet. The crest of the emergency spillway was designed to be at elevation 1183 feet. Figure 1 shows the location of the subject dam within the county as well as a plan view of the existing embankment and emergency spillway. According to the Soil Conservation Service (SCS), now known as the Natural Resources Conservation Service (NRCS), Dam Inventory sheet, the dam was originally designed and constructed as a Class 'A' or low-hazard dam. The state Safe Dams program classifies the existing dam as a Category 2 structure. When designed, the emergency spillway (now referred to as an auxiliary spillway) had a four percent chance of operating in any given year. This results in the auxiliary spillway operating during storm events equal to and greater than the 25-year event. With the exception of engineering, land acquisition, and project administration, the dam was completed for a cost of approximately \$48,000.



Needs and Demand Evaluation

Population projections through the year 2025 were obtained from the Pickens County Comprehensive Plan (prepared by the North Georgia Regional Development Center in April 2003). Projections to 2057 were extrapolated based on the assumption of the same constant growth rate that was shown in the Comprehensive Plan. These projections can be seen in Table 1.

Population Projection				
	Population			
Year	Projection			
2000	22,983			
2005	28,654			
2010	35,275			
2015	43,044			
2020	53,275			
2025	64,784			
2030*	79,036			
2035*	96,425			
2040*	117,638			
2045*	143,518			
2050*	175,092			
2055*	213,613			
2057*	232,411			

Table 1

Water demand projections were calculated based on population projections and water withdrawal data for Pickens County in 2000. According to the US Census, the population of Pickens County was 22,983 in 2000, while the water withdrawal was 3.2 million gallons per day (MGD) based on the document "Water Use in Georgia by County for 2000", (Information Circular 106, Julia Fanning, USGS, Atlanta, 2003). The Pickens County Water Authority currently holds a groundwater withdrawal permit for 0.35 MGD, while the City of Jasper holds a groundwater permit for 0.55 MGD. In addition to the groundwater permits, the City of Jasper holds a surface water withdrawal permit from Long Swamp Creek for 1.0 MGD. Other surface water permits are held by Big Canoe Utilities (2.65 MGD from Blackwell Creek and 1.0 MGD from Lake Pettit) and the Bent Tree Community (0.23 MGD from Lake Tamarack and 0.23 from Chestnut Cove Creek). All totaled, water withdrawal permitted for public use in Pickens County is 6.01 MGD (all numbers are reported in permitted monthly average).

The overall usage was calculated to be 138 gallons per day (gpd) per person. This number was used as a constant through 2057 to create water withdrawal projections. The water withdrawal projection for 2057 was calculated to be approximately 32 MGD. This figure includes all unaccounted for water (UAW), and the assumption that industrial usage would increase with the increase in Pickens County population. Water withdrawal projections are shown in Table 2.

Data Source: from Pickens County Comprehensive Plan *Population calculated based on yearly % growth from 2000-2025

Water Withdrawal Projection				
	Water Withdrawal			
	Projection			
Year	(MGD)			
2000	3.2			
2005	4.0			
2010	4.9			
2015	6.0			
2020	7.4			
2025	9.0			
2030	11			
2035	13			
2040	16			
2045	20			
2050	24			
2055	30			
2057	32			

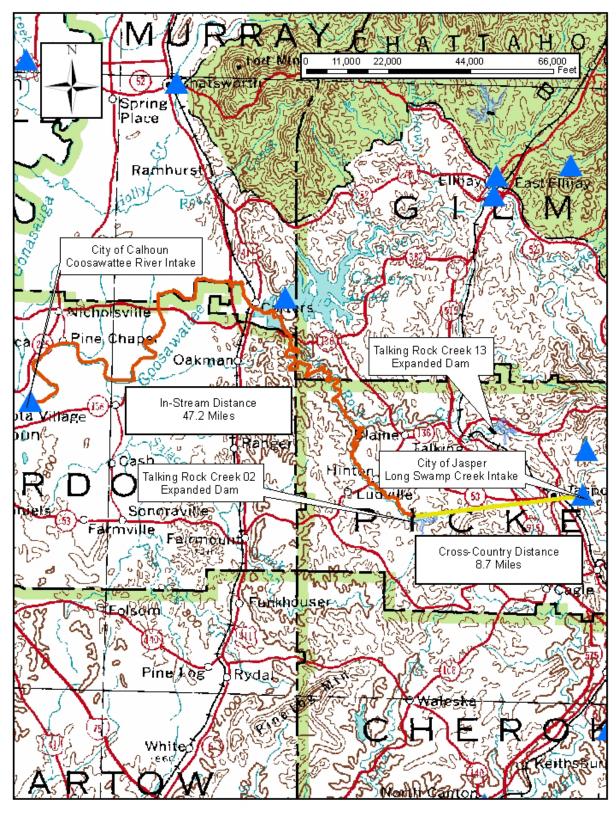
Table 2 Water Withdrawal Projection

Proximity to Surface Water Intakes

Based on the GIS database developed for this project, the closest surface water intake structure is approximately 47.2 miles downstream of the dam on the Coosawattee River. This structure is operated by the City of Calhoun. The downstream path is approximately 9.7 miles along Scarecorn Creek, 14.6 miles along Talking Rock Creek to the lower reregulation reservoir of the Carter Lake system. The remaining 25.3 miles is along the Coosawattee River.

There is an intake structure approximately 8.7 miles to the east operated by the City of Jasper on Long Swamp Creek. The following figure illustrates the location of the nearest surface water intake locations to Talking Creek 02.

Figure 2 Distance to Nearest Intake



ENGINEERING FACTORS

Proposed Dam

The proposed dam, which will incorporate the existing dam, has a crest elevation of 1225 feet, an auxiliary spillway elevation of 1210 feet, and a normal pool elevation of 2000 feet. The proposed dam will impound a reservoir that has a surface area of approximately 232 acres and storage volume of approximately 1,100 million gallons (MG). The configuration of the proposed reservoir is shown in Figure 3.

Several engineering assumptions were made pertaining to spillway configuration. The spillway system for the proposed dam was assumed to consist of a principal spillway in the form of a 2'-6" by 7'-6" interior dimension reinforced concrete riser with a 30-inch diameter reinforced concrete low-level outlet pipe and an auxiliary spillway in the form of a 130-foot wide reinforced concrete chute spillway with ogee crest. The intent of the principal spillway is to approximate the flows that are being discharged by the current spillway system during the 2 through 100-year storm events. The size of the auxiliary spillway was approximated by estimating the peak inflow that would occur during the Probable Maximum Precipitation (PMP) event and computing the spillway width that would be required to pass the estimated inflow with a given amount of hydraulic head. The available hydraulic head was determined by comparing the drainage basin area to lake surface area. The structures that had a drainage basin area to lake surface area ratio equal to or in excess of 10 were allotted 15 feet of hydraulic head to pass the PMP inflows, while the structures that had a ratio of less than 10 where allotted 10 feet of hydraulic head to pass the PMP inflows. The assumption that the dam would be required to pass the inflows resulting from the PMP storm event is based on the history of the Georgia Department of Natural Resources Environmental Protection Division Safe Dams Program (Safe Dams) reviewing plans for water supply reservoir dams regardless of classification. As such, the dam would generally be required to generally comply with the engineering guidelines established by Safe Dams. Based upon the height of the dam (approximately 90 feet), the dam would be required to safely store and/or pass the inflows from the full PMP event. Additionally, the proposed dam would have a relatively high likelihood of being classified as high-hazard or Class 'C' by the NRCS, as well as Safe Dams.

The proposed dam and flood pool will:

- Impact 3 structures
- Require the purchase of 232 acres from 35 parcels
- Require the purchase of 17 acres of easement area for state required buffer
- Impact 4 local/county roads

Figure 4 displays the proposed reservoir area as well as the buffer and affected parcels. The 3 affected structures were identified from aerial photographs. The types of structures were not identified on the ground and could be houses, barns, trailers, etc. A more detailed ground survey will be required to determine the type of each structure and the corresponding purchase price of each structure.

Figure 3 Proposed Reservoir Area Map

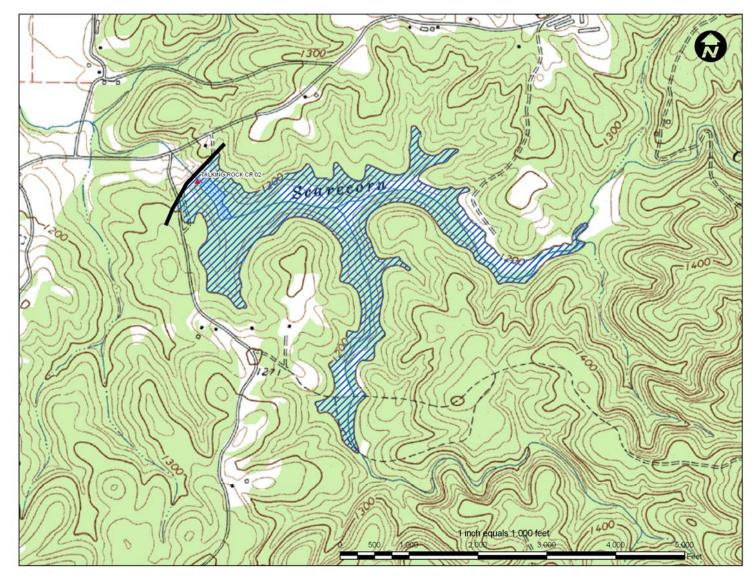
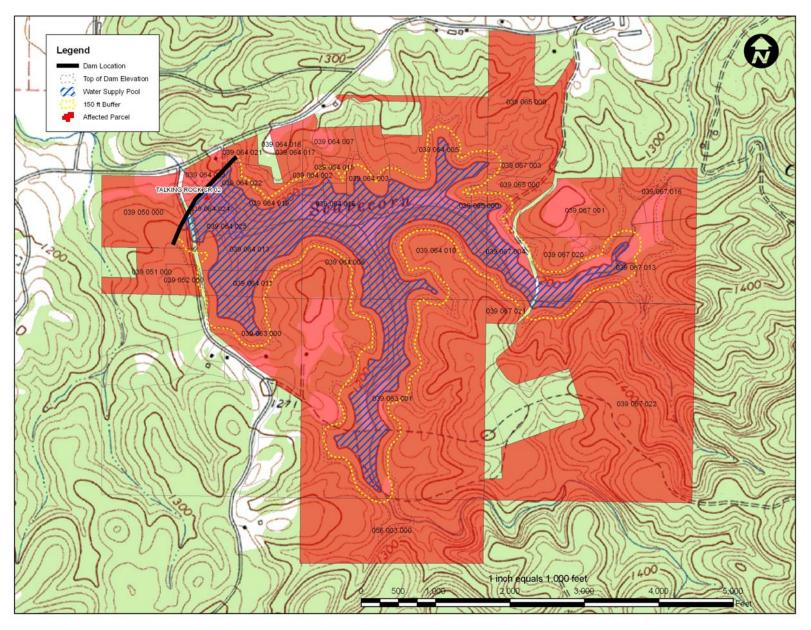


Figure 4 Land Acquisition and Buffer Areas



SAFE YIELD ANALYSIS

Definition

Reservoir safe yield is generally defined as the reliable withdrawal rate of water with acceptable quality that can be provided by reservoir storage through the critical drought period. The critical drought period in the State of Georgia is defined as the drought of record and in any given drainage basin can vary depending on reservoir size and other factors. This study was based on the critical drought period from 1986-1988; however, the current drought could possibly exceed the existing drought of record. If this were to occur, the computed yields detailed herein would be reduced. Safe yield in this study was simulated using a constant average annual demand. The justification for this is that while total water demands after declaration of a drought condition are usually less than normal, this situation is typically offset by higher than average demands prior to declaration of the drought condition. Safe yield is dependent upon the storage and hydrologic (rainfall/runoff/evaporation) characteristics of the source and source facilities, the selected critical drought, upstream and downstream permitted withdrawals, and the minimum in-stream flow requirements.

Analysis Method

The Talking Rock Creek near Hinton gage (USGS 02382200) was selected for use in this analysis. The flow was then used to simulate streamflow in the Scarecorn Creek basin. The modeled period for the Hinton gage extends from November 1973 to present, and includes two major droughts (1986-88 and 1999-2002), plus the current drought. The following drainage area was used in the analysis:

• Dam Site (Scarecorn Creek): 4.87 mi²

The watershed is shown in Figure 5. The maximum estimated pool level at top of dam was selected during the initial screening phase based on USGS topographic mapping. From that level, a freeboard allowance of 15 feet between the top of dam and the auxiliary spillway was incorporated to pass the spillway design flood (assumed to be the probable maximum flood). Additional depth to maintain existing flood storage volume (1420 Ac-ft, or 463 MG) was subtracted from the auxiliary spillway elevation to compute the water supply pool elevation used in the analysis of safe yield. Note that more detailed topographic mapping would be needed to more closely approximate the safe yield of the proposed reservoir. Table 3 summarizes the various reservoir elevations and approximate storage volumes. Calculation of stage-area and stage-storage curves is presented as Figure A-1 in the Appendix. Figure 6 below is the stage-storage curve for the reservoir.

KING ROCK CR 02 Legend Dam Location Lake Elevation . Dam Watershed 1 inch equals 2,000 feet 2,000 4,000 6,000 Feet .000

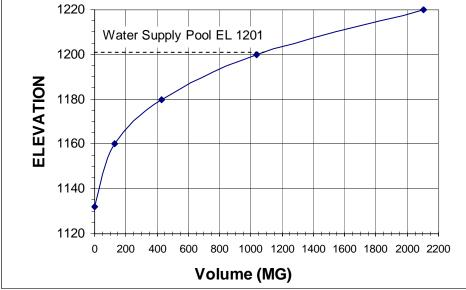
Figure 5 Watershed Location Map

Stage	Elevation	Volume (Million Gallons)
Maximum Pool (Top of Dam)	1225	2,450
Flood Pool (Auxiliary Spillway Crest)	1210	1,550
Water Supply Pool	1201	1,100

Figure 6

Table 3 **Summary of Reservoir Data**

Stage-Storage Curve						
r Cu	nnly		II 1 2	∩1		 _



A reservoir operations model was developed to incorporate daily gage data from the selected USGS gage and reservoir shape parameters for estimation of evaporation. The following assumptions were incorporated into the analysis for the estimation of safe vield:

Assumptions:

- 1. Dead storage of 20% of gross reservoir storage was incorporated to allow for sediment storage and poor water quality in lower reservoir strata.
- 2. Usable water supply storage was assumed to be the water supply pool storage (calculated as noted above) less dead storage.
- 3. No downstream permitted withdrawals were identified.
- 4. No upstream withdrawals were identified.
- 5. For the dam site, minimum in-stream flow of 30/60/40 percent average annual flow (AAF) was used. This MIF applies as follows: 30% AAF for July through November; 60% AAF for January through April; and 40% AAF for May, June and December.
- Return flow from wastewater discharges or septic systems was not 6. considered in the analysis.

- 7. Evaporation loss was based upon net historical evaporation rates (maximum average day) for each month as recorded as Allatoona Dam (Station No. 181) in Bartow County. Lake evaporation was assumed to be equal to 70% of pan evaporation during each month. Surface area was approximated by a regression equation relating storage to surface area (Figure A-2, Appendix).
- 8. Streamflow data from the USGS gage was applied in direct proportion of drainage areas to simulate flow into the reservoir and at the diversion location.
- 9. Total seepage losses would be less than the MIF requirements and, therefore, did not need to be separately considered.
- 10. Safe yield is that quantity of water that can be provided to meet water demands during the critical drought period.

The attainable safe yield during the analyzed period was found by iteration of the daily mass balance equation:

```
Ending Storage = (Beginning Storage) + (Natural Inflow) – (Water Supply) – (Evaporation) – (MIF)
```

The trial safe yield value was varied until the reservoir level just reached the dead storage value, and recovery of the reservoir was computed.

RESULTS

Incorporating the above assumptions, the estimated safe yield of the site was computed. The results of the safe yield analysis are presented in Table 4. It should be noted that these estimated safe yield values are based on USGS topographic mapping. The estimates could vary significantly based on more detailed mapping, which would be required as part of a final safe yield analysis. The table below presents the estimated safe yield and refill time.

Τ	Table 4				
Safe Yie	Safe Yield Summary				
Estimated Safe	Refill Time*				
Yield	(years)				
(mgd)	-				
1.0	4				

*Refill time is the time from start of drawdown until complete refill to water supply pool

The variation of reservoir elevation over time for the above assumed safe yield is reflected in Figure 7.

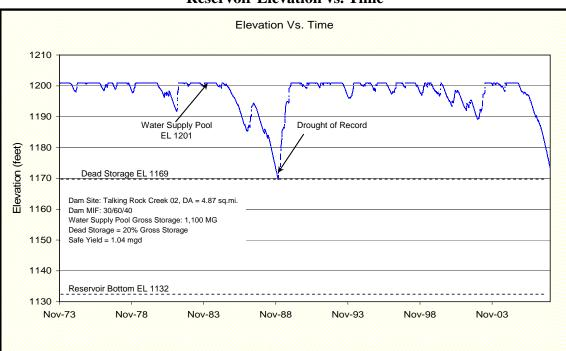


Figure 7 Reservoir Elevation vs. Time

ENVIRONMENTAL CONSIDERATIONS

Preliminary Studies

To evaluate the potential environmental impacts, permitting and compensatory mitigation associated with Talking Rock Creek 02, preliminary ecological studies were conducted by JJG. These studies consisted of a desktop survey and wetland approximation field surveys to estimate wetlands and streams occurring within the project area. While this evaluation is not sufficient for Clean Water Act Section 404 permitting, field surveys add increased confidence to the desktop evaluation. All estimates of jurisdictional waters, permitting requirements, and compensatory mitigation requirements/cost estimates presented herein are very general and preliminary in nature. Detailed studies would be necessary to definitively determine permitting requirements.

Prior to conducting field surveys, desktop evaluations were performed with available data resources including the U.S. Geological Survey 7.5-minute topographic maps and U.S. Fish and Wildlife Service (USFWS) National Wetland Inventory (NWI) maps. JJG ecologists then performed a reconnaissance-level site visit to the Talking Rock Creek 02 site to verify and supplement the desktop evaluation. Subsequent to field surveys, observations were transcribed into an ArcView GIS database for analysis. Preliminary estimates of jurisdictional waters (i.e., wetlands, streams, open waters) occurring within the Talking Rock Creek 02 project area are provided below.

Wetlands

The *Classification of Wetlands and Deepwater Habitats of the United States* (Cowardin Classification System) defines the Palustrine System as all nontidal wetlands dominated by trees, shrubs, persistent emergent vegetation, emergent mosses or lichens, and all such wetlands that occur in tidal areas where salinity is less than 0.5 percent. It also includes wetlands lacking such vegetation, but with all of the following four characteristics: 1) area less than 20-acres; 2) the lack of active wave-formed or bedrock shoreline; 3) water depth in the deepest part of basin less than 6.6 feet at low water; and 4) salinity due to ocean-derived salts less than 0.5 percent.

The Lacustrine System includes wetlands and deepwater habitats with all of the following characteristics: 1) situated in a topographic depression or a dammed river channel; 2) lacking trees, shrubs, persistent emergent vegetation, emergent mosses or lichens with greater than 30-percent areal coverage; and 3) total area exceeds 20 acres. Wetlands and deepwater habitats less than 20-acres are also included in this system if an active waveformed or bedrock shoreline feature makes up all or part of the boundary, or if the water depth in the deepest part of the basin exceeds 6.6 feet at low water.

Office and field reviews determined that approximately 28 acres of palustrine wetlands and approximately 2 acres of lacustrine/palustrine open waters exist within the Talking Rock Creek 02 project area. These systems are primarily associated with Indian Branch and unnamed tributaries within the proposed reservoir pool limits. Cowardin classifications of the wetland systems range from palustrine forested to palustrine emergent with hydrologic regimes ranging from saturated to seasonally flooded.

Streams

The Cowardin Classification System defines lower perennial streams as low gradient streams with slow water velocities and substrates comprised mainly of sand and mud. Intermittent streams are defined as streams flowing for only part of the year. When water is not flowing, it may remain in isolated pools or surface water may be absent. Ephemeral streams flow only in direct response to precipitation and do not receive groundwater contributions.

Office and field reviews indicate that approximately 14,117 linear feet of lower perennial streams and approximately 1,697 linear feet of intermittent streams are located within the maximum reservoir pool limits of Talking Rock Creek 02. Ephemeral streams were not identified due to the preliminary nature of the studies. Refer to Figure 8 for locations of these jurisdictional features.

Cultural Resources

Review of existing cultural resources information indicated one identified cultural resource site (Talking Rock Creek Watershed Dam 02) within the maximum reservoir pool limits of Talking Rock Creek 02. A Phase I Cultural Resources Survey (conducted to the standards of Section 106 of the National Historic Preservation Act) and coordination with Georgia Historic Preservation Division would be required to determine potential Cultural Resources impacts for any proposed reservoir project.

Threatened and Endangered Species

Review of existing threatened and endangered species information did not identify any known occurrences of protected species within the maximum reservoir pool limits of Talking Rock Creek 02. Eight protected species are known from Pickens County, Georgia and include seven faunal and one floral species. Refer to Table 5 for a summary of protected species located in Pickens County and potential habitat for these species within the maximum reservoir pool limits.

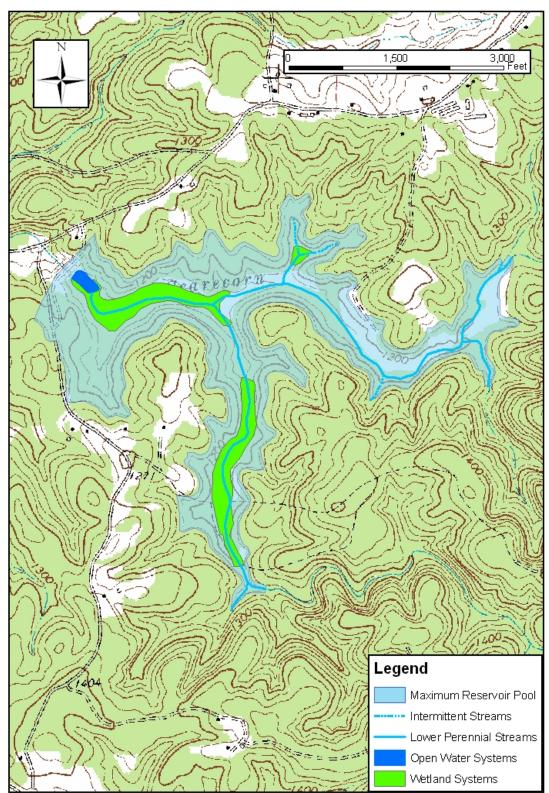


Figure 8 Jurisdictional Areas Location Map

Scientific Name	Vernacular Name	Federal Status	State Status	Habitat Present (Yes/No)	Preferred Habitat
Faunal					·
Cambarus speciosus	beautiful crayfish	NA	E	Yes	medium-sized streams with clear to lightly cloudy water flowing swiftly over rocky substrates
Cyprinella caerulea	blue shiner	Т	Е	No	found in pools, backwaters, and areas with moderate current of cool, clear, small to medium –sized rivers with sand, gravel, or cobble substrate
Etheostoma etowahae	Etowah darter	Е	Е	No	riffles of clear water streams with moderate to strong current over gravel or cobble substrate; typically associated with swiftest portion of riffles; species is intolerant of impoundment
Etheostoma scotti	Cherokee darter	Т	Т	No	shallow water in small to medium creeks with rocky bottoms in the Coosa River Basin
Haliaeetus leucocephalus	bald eagle	D	Т	No	forages along rivers, estuaries, and impoundments
Percina antesella	amber darter	E	E	No	riffle areas comprised of cobble-gravel substrates with moderate to swift currents of the Etowah River basin and its larger tributaries
Percina aurolineata	goldline darter	Т	Е	No	main channels of small to medium-sized rivers in areas with rapids ≥ three feet; shallow, rocky riffles w/ swift currents in medium-sized rivers
Floral					1 11 11
Waldsteinia lobata	Piedmont barren strawberry	NA	R	No	rocky acidic woods along streams with mountain laurel; rarely in drier upland oak- hickory-pine woods

 Table 5

 Summary of Protected Species for Pickens County, Georgia

T= threatened, E= endangered, D= delisted, NA= not applicable

Trout Streams

Review of available resources indicates two secondary trout streams (Scarecorn Creek and an unnamed tributary) are located within the maximum reservoir pool limits of Talking Rock Creek 02.

303(d) and 305(b) Listed Streams

Review of available resources indicates that one 303(d) listed stream (Scarecorn Creek) is located within the maximum reservoir pool limits of Talking Rock Creek 02.

Section 404/401 Permitting

The U.S. Army Corps of Engineers (USACE) regulates the discharge of dredged or fill material into the Nation's Waters under Section 404 of the Clean Water Act. Construction of an impoundment and flooding jurisdictional streams/wetlands is regulated by the USACE. Two types of permits are available through the USACE: Nationwide and Individual Permits. Nationwide Permits (NWP) have been established previously by the Chief of Engineers for projects that have minimal cumulative impacts to the Nation's Waters. Examples of the most commonly used NWPs include site development, minor road crossings, maintenance activities, and utility line discharges. Specific criteria and conditions were established that must be satisfied prior to obtaining authorization of a NWP from the USACE. In addition, the Savannah District of the USACE issued Final Nationwide Permit Regional Conditions effective May 11, 2007.

Individual Permits (IP) are required for projects having more than minimal cumulative adverse impacts on the Nation's waters. The development of a water supply reservoir would typically require an IP. IP's involve significantly more information, documentation, and coordination with regulatory agencies and are considerably more difficult to acquire than a NWP. Prior to coordination with the USACE regarding the construction of an impoundment, required information would consist of, but not be limited to, the following information:

- Justification of Purpose and Need for the project
- Alternatives analysis of other water supply options evaluated to meet the need
- Wetland delineation with surveyed boundaries of USACE jurisdictional waters
- Phase I cultural resources and protected species surveys
- Detailed description of proposed project and proposed impacts to jurisdictional waters
- Detailed analysis of flow releases documented with population analysis and system modeling
- Avoidance and minimization of jurisdictional waters analysis
- Identification of adjacent property owners
- Development of a conceptual compensatory mitigation plan

Following completion of these items, a complex project meeting would typically be scheduled with the USACE Northern Area Section Office (Morrow, GA) to present the proposed project. Subsequent to the meeting, and if a project is tentatively accepted by the regulatory agencies, formal application and preparation of an IP would start. Following submittal of an IP, the application must be advertised for public comment. The USACE prepares the public notice, which includes detailed applicant information such as site location, proposed impacts, cultural resources, protected species, and proposed mitigation. The public notice would be advertised for 30 days and is also submitted to regulatory agencies including the Environmental Protection Agency (EPA) and USFWS, adjacent property owners, and to the USACE general mailing list. Applicants will be required to respond to inquiries received during the public notice process. Public hearings could be required if substantial adverse comments are received from the coordinating agencies or the public. Additional information and permitting required would consist of a Section 401 Water Quality Certification from the Georgia Environmental Protection Division (EPD). This certification must be issued for an IP to be valid. Depending on the level of impacts associated with the proposed reservoir, an Environmental Assessment or Environmental Impact Statement could be required by the USACE as well. Based on previous project experience, the level of controversy and environmental issues raised during agency and public review, a typical new reservoir project may require permitting times of 5 years or more.

Compensatory Mitigation

To determine the amount mitigation potentially required for jurisdictional impacts within the Talking Rock Creek 02, the USACE's Standard Operating Procedure (SOP) for Compensatory Mitigation (March 2004) was utilized. The SOP uses a series of factors such as location, type, existing condition, type of impact, etc. to generate a multiplying "factor." That factor is then multiplied by the impact area (acreage or linear footage) to calculate the required mitigation credits. To determine an average factor for jurisdictional areas associated with the Talking Rock Creek 02, various conditions observed during the field surveys were utilized. *However, it is imperative to note that this document only serves as a guideline if impacts <u>do not</u> exceed 5,000 linear feet of stream or ten acres of wetland impacts. Potential impacts for the Talking Rock Creek 02 would significantly exceed this threshold and actual compensatory mitigation requirements would likely be substantially different from SOP estimates. Currently, the USACE Savannah District Office is developing a new SOP for large-scale projects focused on reservoirs. It is anticipated that this SOP would be issued mid-2008.*

Utilizing the 2004 SOP and the approximated acreage and linear feet of jurisdictional waters located within the Talking Rock Creek 02 project area, an estimate of compensatory mitigation credits can be determined. Multiplying factors used for this analysis include: 6.7 for wetland systems, 5.7 for open waters, 12.7 for lower perennial streams, and 7.6 for intermittent streams. This factor was then multiplied by the acreage/linear footage to determine an estimated number of mitigation credits required. The number of credits was then multiplied by an average credit price to estimate the final estimated compensatory mitigation cost associated with the Talking Rock Creek 02. Refer to Table 6 for estimated impacts to jurisdictional waters and an estimate of mitigation credits required and associated costs.

Stream Buffer Variance

The Georgia Erosion and Sedimentation Act of 1975 (GESA), as amended, requires that a 25-foot (50-ft designated trout waters) vegetated buffer be maintained along all state waters. Any land disturbing activities within the buffer would require obtaining a stream buffer variance from the EPD. The local issuing authority is responsible for determining if state waters are on-site and is responsible for determining if a stream buffer variance is required.

The GESA has a number of activities that are considered for stream buffer variances, including public water system reservoirs. Based on current regulations, reservoir construction would likely qualify for a variance. Attendant features such as pipelines and roadways, would likely be exempt from GESA regulations if stream crossings are constructed nearly perpendicular.

EPD Water Withdrawal Permit

Georgia EPD requires a permit for withdrawal of 100,000 gallons per day or more of either surface water or ground water. In addition to justification of need for water for up to 50 years in the future, water withdrawal permits typically require the preparation of water conservation, drought contingency, water supply/watershed protection, and reservoir management plans. A public hearing may be required as part of the withdrawal permitting process. EPD requires that its comments on the component plans be addressed before moving forward with issuing the water withdrawal permit. Based on previous permitting experience, a water withdrawal permit can be obtained within 5 to 7 months, depending on EPD's review time and the extent of their comments.

Source Water Protection Plan

Amendments to the Federal Safe Drinking Water Act (SDWA) have brought about a new approach for ensuring clean and safe drinking water served by public water supplies in the United States. Management of a drinking water source now requires a Source Water Protection Plan. This plan basically defines watershed management strategies for ensuring that the water supply is not compromised by potential pollutant sources. Typically these sources are unmanaged development, but they can also include industrial sources that can potentially contaminate the water supply. The entity that operates this reservoir for water supply would be required to produce and implement the Plan. The Plan should also address any source water from outside the reservoir watershed that would be used to fill the reservoir, i.e., pumped/storage sources. The cost and schedule for producing a Source Water Assessment and the corresponding Source Water Protection Plan have not been included in any of the estimates presented in the report.

PROJECT CONSTRUCTION COST ESTIMATE NARRATIVE

Dam and Reservoir

The construction cost estimate for the proposed dam was based upon the general description provided in the background section of the report. Additionally, the following assumptions were made regarding the geometry of the dam.

- Upstream slope of 3H to 1V
- Downstream slope of 3H to 1V
- Upstream slope wave action protection in the form of riprap from 30 feet below the crest of the dam to 5 feet below the crest of the dam. Riprap supported by a berm located 30 feet below top of dam.
- Downstream slope having nearly horizontal 12-foot wide berms at 30-foot vertical intervals to control surface water runoff and erosion
- Crest of dam having a width of 25-feet

In addition to the above geometric considerations, the following internal drainage configurations were also considered in the estimation of construction costs.

- Chimney drain located at the downstream edge of the crest
- Trench drain located at 1/3 the distance from the downstream toe to the crest

A plan view and cross section of the proposed dam is provided in Figures 8 and 9.

Contained below are the items estimated to develop the construction cost estimate. We caution that the quantities and associated prices are based upon limited engineering evaluation and will likely change as the project proceeds into detailed evaluation and design.

Mobilization and Demobilization

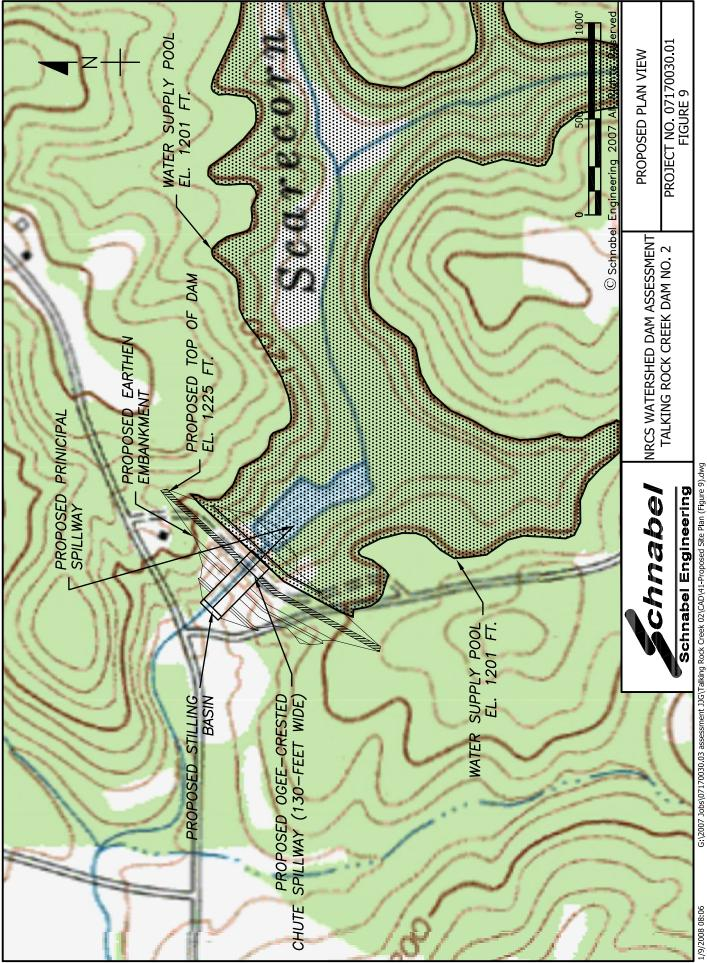
Mobilization and demobilization is a lump sum item estimated at 6 percent of the unit rate sum of the construction items.

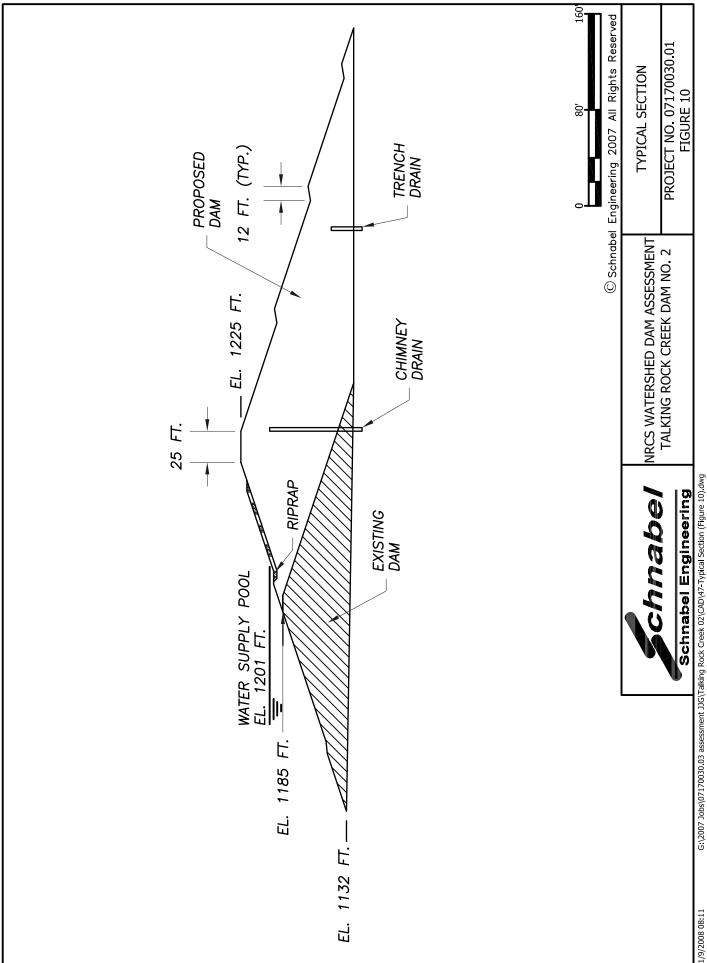
Erosion and Sedimentation Control

Erosion and sedimentation control is a lump sum item estimated at 2 percent of the sum of unit rate construction items.

Control of Water

Control of water is a lump sum item estimated at 3 percent of the sum of unit rate construction items. This item includes the control of both surface water and groundwater and will likely consist of stream diversion, cofferdam construction and maintenance, pumping, and well points, as well as any other means of controlling water during construction.





Clearing

Clearing is a unit rate item measured in acres associated with the removal of trees and other vegetation from the reservoir. The estimated area of clearing was assumed to be equal to the surface area of the reservoir at the normal pool elevation.

Clearing and Grubbing

Clearing and grubbing is a unit rate item measured in acres associated with the removal of trees, other vegetation, and associated root mats in the areas to receive structural fill or concrete. The estimated area of clearing and grubbing was assumed to be equal to the footprint of the proposed dam plus an additional 50-foot perimeter around the proposed dam.

<u>Earth Fill</u>

Earth Fill is a unit rate item measured in cubic yards. The computed volume of earth fill represents the estimated quantity required to construct the dam as described herein. The estimated quantity was computed using an AutoCad Civil 3D computer model based on the proposed grading and existing topography. In addition to the proposed embankment earth fill, foundation excavation backfill was calculated (see Excavation, Common for details) and added to the embankment earth fill to determine the total quantity of earth fill.

<u>Drain Fill</u>

Drain Fill is a unit rate item measured in cubic yards. The computed volume of drain fill represents the estimated quantity of fine and coarse-grained drain material required to construct the internal drainage system as described herein. For the purposes of this study, no differentiation was made between fine and coarse drain fill. In addition, the quantity for the trench drain was assumed to be equal to half of the chimney drain quantity. The chimney drain was assumed to have a top elevation equal to the proposed normal pool elevation and a bottom elevation approximated at the limits of the foundation excavation. The chimney drain was assumed to have a width of three feet and run the length of the dam from one abutment, into the floodplain, and up the other abutment tying into residual soils.

Excavation, Common

Excavation, Common is a unit rate item measured in cubic yards associated with the removal of unsuitable material (soils) within and adjacent to the footprint of the proposed dam. The volume of common excavation was calculated by approximating the surface area of the floodplain within the limits of clearing and grubbing as well as the depth of excavation within the same area. The surface area of the floodplain was approximated using available topographic maps. The depth of excavation was estimated from the boring data included in the design plans for the existing dam.

<u>Riprap</u>

Riprap is a unit rate item measured in tons. The computed weight of riprap represents the estimated quantity required to construct the wave-action berm as described herein. Riprap was assumed to be placed on the upstream slope of the dam. The section of riprap was assumed to extend 30 vertical feet, have a thickness of about $2-\frac{3}{4}$ feet, and traverse the length of the proposed dam.

Permanent Turf Establishment

Permanent Turf Establishment is a unit rate item measured in acres associated with the establishment of a permanent turf at the conclusion of construction activities for the proposed dam. The estimated area of permanent turf establishment was assumed to be equal to the estimated area of clearing and grubbing.

Concrete, Class 4000

Concrete, Class 4000 is a unit rate item measured in cubic yards associated with the construction of the reinforced concrete auxiliary chute spillway. The volume of concrete was estimated by comparing the proposed auxiliary spillway drop in elevation and width to the drops in elevation and widths of constructed reinforced concrete chute spillways. A relationship was developed between the drop in elevation and width of the constructed spillways and the required quantity of concrete. This relationship was applied to the proposed dam to estimate the quantity of concrete.

Principal Spillway Reinforced Concrete Pressure Pipe

Reinforced Concrete Pressure Pipe (RCPP) is a unit rate item measured in feet. The computed length of RCPP represents the estimated quantity required to construct the principal spillway conduit described herein. The RCPP was assumed to be placed through the base of the proposed dam from the upstream toe to the downstream toe. The diameter of the pipe was assumed to be equal to the diameter of the pipe in the existing dam.

Concrete, Class 3000 (mass)

Concrete, Class 3000 is a unit rate item measured in cubic yards associated with the construction of the concrete cradle beneath the principal spillway pipe. The concrete cradle was assumed to be designed as a Soil Conservation Service Type A2 cradle and run the length of the principal spillway pipe minus ten feet.

Reinforced Concrete Riser

The Reinforced Concrete Riser is a lump sum item associated with the construction of the reinforced concrete principal spillway structure. The cost was estimated by comparing the proposed principal spillway riser height to the heights of constructed reinforced

concrete riser structures. A relationship was developed between the height of the constructed spillways and the cost to construct them. This relationship was utilized to estimate the cost of the proposed riser structure.

Land Acquisition

The costs associated with land acquisitions are unit rate items based upon the number of acres that will need to be purchased at the top-of-dam elevation, the number of acres that will need to be managed for a 150-foot buffer around the normal pool, and the number of houses that will need to be purchased. For the purposes of the buffer management, only the portions of the buffer above top-of-dam elevation were considered. The costs to purchase the land were estimated based upon available records of recent land sales. The cost to manage the buffer was assumed to be 60 percent of the land purchase cost. The cost of each structure impacted was assumed to be \$200,000.

Roadway Relocation

To construct the proposed project, four roads will be impacted. These roads may need to be raised, relocated, or modified to accommodate the new reservoir; however, no consideration was given to the relocation of the roads in this study. A more detailed evaluation would need to be performed to evaluate the impact on existing roadways and the associated cost.

Compensatory Mitigation

The simplest mitigation option is typically purchasing credits from a bank. Compensatory mitigation credits may be purchased from an approved mitigation bank or through the Georgia Land Trust Service Center if a bank is not available within the project area. Based on recent projects, wetland credits range from \$7,000-\$10,000 per credit and stream credits range from \$70-\$110 per credit. An option to purchasing credits is to obtain credits by conducting on-site restoration or preservation of jurisdictional waters.

 Table 6

 Talking Rock Creek 02 Estimated Impacts and Overall Mitigation Banking Cost

 Analysis

Impact Type	Estimated Impact Acres/Linear Feet	Projected Credits Needed	Projected Cost* \$90/stream credit \$7,500/wetland credit
Wetland	27.65 A.	185	\$1,387,500
Intermittent Stream	1,697.0 l.f.	12,897	\$1,160,730
Lower Perennial Stream	14,117.0 l.f.	179,286	\$16,135,740
Open Water	1.48 A.	8	\$60,000
Total	29.13 acres / 15,814 lf	193 wetland / 192,183 stream**	\$18,743,970

*Cost is based on recent quotes from banks within the Coosawattee River Basin. Actual banking price may be higher or lower than estimated depending on the date of purchase and credit availability.**Total required credits calculated using the March 2004 Standard Operating Procedure mitigating guidelines established by the US Army Corps of Engineers, which only serves as a guideline for large projects.

Estimated Project Construction Cost

The total project cost is estimated at \$48,000,000. Table A-1, located in the appendix, shows an itemized breakdown of the costs associated with enlarging the existing dam and reservoir. These costs are estimates and are based on multiple assumptions.

APPENDIX

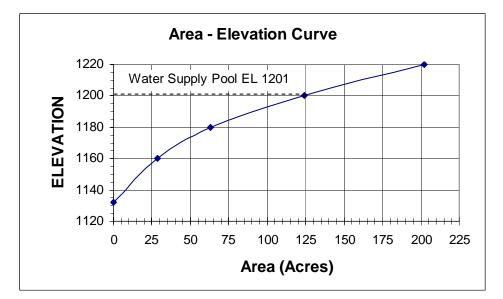
FIGURES

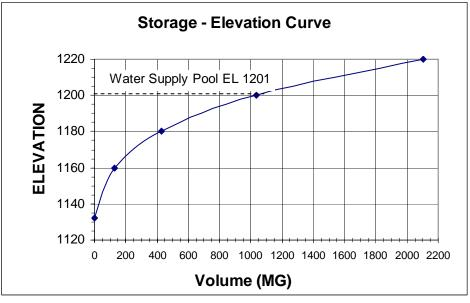
Figure A-1	Stage Storage / Stage Area Curves
Figure A-2	Regression Equations for Area to Storage and Depth to Storage
Figure A-3	Storage vs. Time and Elevation vs. Time for Assumed Safe Yield

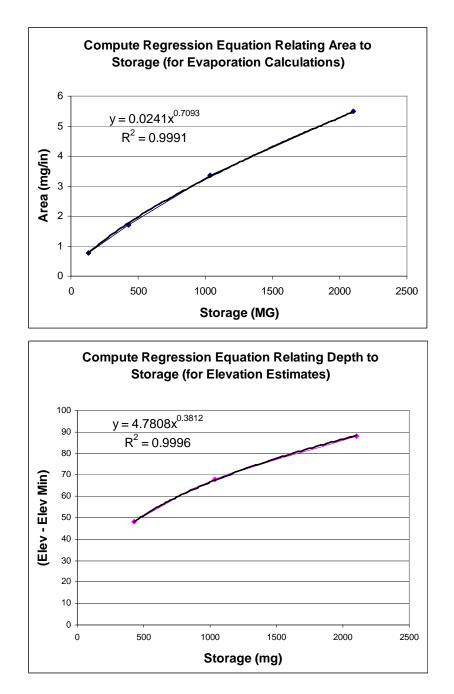
TABLES

Table A-1Total Project Opinion of Cost

Talking Rock Creek 02 Area and Storage Curves							
Elev.	Elev. Area Area Inc. Vol. Cumulative Vol						
	Acres	mg/in	A-FT	A-FT M Gal			
1132 0.0 0 0 0							
1152	28.5	1	399	399	0 130		
1180	62.9	1313	428				
1200							
1220	202.5	5	3267	6450	2102		

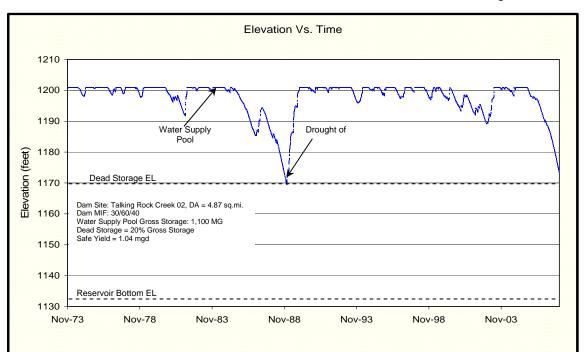






Talking Rock Creek 02

Figure A-3



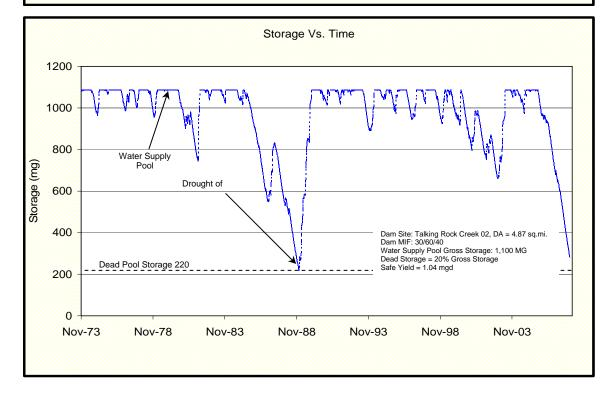


Table A-1

Talking Rock Creek No. 2

TOTAL PROJECT OPINION OF COST

<u>Item .</u> <u>No.</u>	Description of Work	<u>Estimated</u> <u>Quantity</u>	<u>Unit</u>	<u>Unit Price</u>	<u>Amount</u>
1.	Mobilization and Demobilization	1	Job	Lump Sum	\$546,827
2.	Erosion & Sediment Control	1	Job	Lump Sum	\$182,276
3.	Control of Water	1	Job	Lump Sum	\$273,413
4.	Clearing	124	Ac	\$2,500	\$310,000
5.	Clearing & Grubbing	14	Ac	\$5,000	\$70,000
6.	Earth Fill	290,258	Cu-Yd	\$4	\$1,161,032
7.	Drain Fill	7,835	Cu-Yd	\$75	\$587,625
8.	Excavation, Common	6,524	Cu-Yd	\$5	\$32,620
9.	Riprap	11,376	Ton	\$75	\$853,200
10.	Permanent Turf Establishment	14	Ac	\$2,000	\$28,000
11.	Concrete, Class 4000 (reinforced)	6,602	Cu-Yd	\$850	\$5,611,700
12.	Concrete, Class 3000 (mass)	114	Cu-Yd	\$400	\$45,600
13.	30-Inch RCP	610	Feet	\$400	\$244,000
14.	Principal Spillway Riser	1	Lump Sum	\$170,000	\$170,000
	Dam Construction Cost Estimate				\$10,116,292
15.	Land Acquisition	232	Ac	\$20,000	\$4,640,000
16.	Easement Acquisition	17	Ac	\$12,000	\$204,000

17.	Building Acquisition	3	Buildings	\$200,000	\$600,000
	Land Acquisition Cost Estimate				\$5,444,000
18.	Wetland	185	Credits	\$7,500	\$1,387,500
19.	Intermittent Stream	12,897	Credits	\$90	\$1,160,730
20.	Lower Perennial Stream	179,286	Credits	\$90	\$16,135,740
21.	Open Water	8	Credits	\$7,500	\$60,000
	Impacts and Overall Mitigation Cost Estimate				\$18,743,970
	Construction, Land Acquisition, Mitigation	<u>n Estimate</u>			\$34,304,262
	Contingency at 25%				\$8,576,066
	Professional Services at 15% *				\$5,145,639
	Total Project Estimate				\$48,025,967
	Suggested Project Estimate				\$48,000,000

*Professional services include but are not limited to engineering, construction management legal, appraisals, and environmental consulting.